Basic Deed Research for House History

Finding the date a house was built is fairly straightforward these days with so much information available online. Briefly, tracing the ownership of a property involves first finding the Book and Page of the current deed.

Starting at the Medford Online Assessment Database, type in the address of the property you are researching and you get a sheet describing the property.

	WEDFORD, MA	OVISION GOVERNMENT SOLUTIONS
	Search Street Listing Sales Search Back Home	
	Property Lookup	
	Search: 110 Allston Street	Address v Q Search
	Enter an Address	
8		
		(c) 2022 Vision Government Solutions, Inc. All rights reserved.

	RD, MA			VISION MENT SOLUTIONS
Search Street Listing	Sales Search Back	Home		
110 ALLSTON ST			Q Sales 🚔 Print	Field Card • Map It
Location 11	0 ALLSTON ST	Mb	u K-04/89///	
Acct# 66	93	Own	TENNEY WILLIAM A	
Assessment	HL 11	P	D 6693	
Building Count 1				
Current Value				
		Assessment		
Valuation Year		Improvements	Land	Total
2022		0.07,108	0000,000	0.000.000
Owner of Record				
Owner TENNEY WILLIAM Co-Owner GEROULD SUSAN		Sale Price Certificate	0.00	
Address 110 ALLSTON ST		Book & Page	24542/0078	
MEDFORD, MA 02	155		05/17/1994 00	
Ownership History				
		Ownership History		
Owner	Sale Price	Certificate Bool	& Page Instrume	ent Sale Date

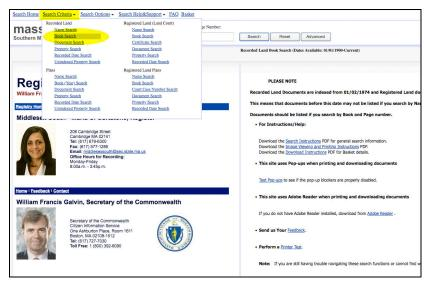
Look for the Book and Page of the property. This is where the deed is located at the Registry of Deeds in Cambridge.

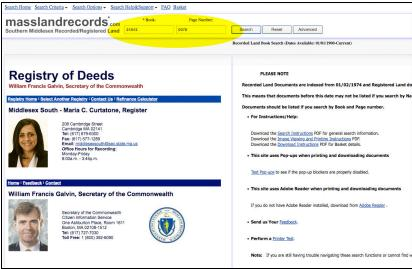
	MEDF	ORD, M	A				ISION ENT SOLUTIONS
Search	Street Listin	g <u>Sales Sea</u>	rch Back	Home			
110 ALI	LSTON ST	7				A Sales 🚔 Print 🚺	Fleid Card • Map It
	Location	110 ALLSTON	N ST		Mblu	K-04/89///	
	Acct#	6693			Owner	TENNEY WILLIAM A	
4	Assessment	0.000			PID	6693	
Bui	Iding Count	1					
Current Va	lue						
				Assessme	ent		
	Valuation Ye	ear		Improvements		Land	Total
2022					0107,108	0000,000	0.000
Owner of	Record						
Owner	TENNEY WIL				e Price	1.000	
Co-Owner Address	GEROULD SU				tificate k & Page 24	542/0078	
Contraction of the second	MEDFORD, N			Sale		/17/1994	
Ownership	History						
Ownership	History			Ownership H	istory		

Then visit the online website of the Middlesex Registry of Deeds and select Search Criteria at the top.

Search Home Search Criteria Search Options Search Help&Support FAQ Basket	
masslandrecords.com Book: Page Number: Southern Middlesex Recorded/Registered Land	Search Reset Advanced Recorded Land Book Search (Dates Available: 01/01/1900-Current)
Registry of Deeds William Francis Galvin, Secretary of the Commonwealth Registry Home 1 Select Another Registry 1 Contract Us 1 Refinance Calculator Middlesex South - Maria C. Curtatone, Register Cambridge Street Cambridge MA (211) The: (17) 79-95000	PLEASE NOTE Recorded Land Documents are indexed from 01/02/1974 and Registered Land do This means that documents before this date may not be listed if you search by Nau Documents should be listed if you search by Book and Page number. • For Instructions/Help: Download the Search Instructions PDF for general search information.
Fac: (617) 677-729 Banal: modesexodh@exectate.ma.us Office Hours for Recording: Soloam - 345p.m.	Download the <u>Image Verwing and Printing Instructions</u> PDF. Download the <u>Download Instructions</u> PDF For Basket details. • This site uses Pop-ups when printing and downloading documents <u>Test Pop-ups</u> to see if the pop-up blockers are properly disabled.
William Francis Galvin, Secretary of the Commonwealth	This site uses Adobe Reader when printing and downloading documents
Secretary of the Commonwealth Creat Arbourne Black Second 611	If you do not have Adobe Reader installed, download from <u>Adobe Reader</u> .
Bestern, MA 027 (DE-M22) Teil (PT 277:503) Teil Free: 1 (800) 392-6090	- Sense of Four (<u>resource</u>) - Perform a <u>Printer Test</u> . Note: If you are still having trouble navigating these search functions or cannot find w

You will then see a drop-down list of various kinds of searches you can do. Under Recorded Land on the left, select Book Search and enter the Book and Page number you had gotten from the Medford database.





When you hit Search, you will get a listing of the relevant documents.

Search Home Search Criteria - Search Options - Search	Help&Support - FAQ E	Basket	
masslandrecords.com Southern Middlesex Recorded/Registered Land	* Book: 24542	Page Number: 0078	Search Reset Advanced
Recorded Land Bo	ok Search (Dates Available: 01	//01/1900-Current) Book: 24542	2 Page Number: 0078 Document Types: Search All Document Types Town: Search All Towns From: 1/1/15
Scleet All Invert Selection Deselect All Print Search Result	View: 20/Page 50/Page 100/	Page	
Rec. Date Book/Page Type Desc.	Town	<u>Doc. #</u>	PLEASE NOTE
<u>255278</u> <u>DEED</u>	MEDPORD	22	Recorded Land Documents are indexed from 01/02/1974 and Registered Land do This means that documents before this date may not be listed if you search by Na Documents should be listed if you search by Book and Page number. • For Instructions/Help: Download the Search Instructions PDF for general search information. Download the Search Instructions PDF for general search information. Download the Search Instructions PDF for general search information. Download the Download the Tosket details. • This site uses Pop-ups when printing and downloading documents Tiest Pop-ups to see if the pop-up blockers are properly disabled. • This site uses Adobe Reader when printing and downloading documents If you do not have Adobe Reader installed, download from Adobe Reader . • Send us Your Fleetback. • Perform a Printer Test. Note: If you are still having trouble navigating these search functions or cannot find w

Select the document you want to view (there may be more than one) and a new screen with more details appears.

* Book: * Page Number: Southern Mildelssox Recorded/Registered Land 2452 0078 Search Rest Advanced Search Mildelssox Recorded/Registered Land 2452 0078 Search Rest Advanced Search Land Book Search (Dates Available: 01/01/1900-Current) Book: 2452 Page Number: 0078 Document Types Town: Search All Towns From: 1//1 Search Land Book Search (Dates Available: 01/01/1900-Current) Book: 2452 Page Number: 0078 Document Types Town: Search All Towns From: 1//1 Select All Incert Selection Desdect All Print Search Rest Yew: 20Page 50Page 100Page View Details View Details View Details View Timages Str01092 252/272 DBED MIDH2020 23 Search Searce Amage Doc.# Street Name Doc.# Street Name Doc.# Street Add Doc.# Towards Add.
Southern Middlesex Recorded/Registered Land 2452 0078 Search Reset Advanced Recorded Land Book Search (Dates Available: 01/01/1909-Current) Book: 24542 Page Number: 0078 Document Types: Search All Document Types: Search All Document Types: Search All Document Types: Town: Search All Towns From: 1/// Search All Insert Selection Deadect All Print Search Result View: 20Page 50Page 100Page Rec. Date Net/Page Tree Neter Search Beck/Page Tree Neter
Salext All Insert Selection Dealect All Print Search Result View: 20/Page 50/Page 100/Page Rec. Date Rec. Date Dec.# Rec. Date Type Dec. St71094 2454272 DBED MEDICRD 252
Rec. Date Book/Pare Time Dase Time Dec.# \$\$1771994 2542/22 DEDD MEDD/SRD 29 \$\$1771994 2542/22 DEDD MEDD/SRD 29 \$\$1771994 11:11:00:000 DEED 2 \$\$1771994 11:11:00:000 DEED
S171/094 DEED MEDFORD 522 Rec. Date Rec. Time Type Dece. of Figs. 10 5.07/1/094 11:11:00.00 2
S171095 255272 DEED MEDFORD S2 159 05/17/1994 11:11:00:000 DEED 2 Intervention 05/17/1994 05/17/1994 11:11:00:000 DEED 2 Intervention 05/17/1994 05/17/1994 05/17/1994 05/17/1994 05/17/1994 Intervention 05/17/1994 05/17/1994 05/17/1994 05/17/1994 05/17/1994 Intervention 05/17/1994 05/17/1994 05/17/1994 05/17/1994 05/17/1994
Street # Street Ame 110 ALLSTON Grantae-4 LEVIN-LOUIS 8. &AL T2NASULE PIN-LOUIS 4. &AL T2NASULE
110 ALLSTON Grantee-4 LEVIN-LOUIS R-&AL T2NASULF PIN-LOUIS A-&AL TENNEY VILLAM A-&UX
Granhor/Granhor 4 LEVIN-LOUIS R. &AL TANASUK PREMIUM AAL TANASUK PREMIUM AALU TENSKY WILLAM AALU
LEVIN LOUIS R & AL TARASU, K FENLOPE A & AL TENNEY WILLIAM A & UX
LEVIN LOUIS R.&AL TABASUK FEDERATOR A AL TENNEY WILLAM A AUX
TARASUK PENELOPE A SAL TENEN VIELAM A SUX
TARASUK FUNLOPE A & AL, TENNEY WILLIAM A & AUX,
TENNY WILLAM A AUX GEROLUD SUSAN &AL
GEROLLD SUSAN &AL.

Then select View Images and you will get a new page view showing the deed you want to see.

Search Home Search Criteria - Search Options - Search Help&Support - FAQ Basket
 Book:
 Page Number:

 Southern Middleser Recorded/Registered Land
 24542
 0078
 Search
 Reset
 Advanced
 Recorded Land Book Search (Dates Available: 01/01/1900-Current) Book: 24542 Page Number: 0078 Document Types: Search All Doc t Types Town: Search All Towns Fr Select All | Invert Selection | Deutlect All | Print Search Result | Vew: 20Page 50Page 100Page View Details View Images
 Res. Date
 Beek/Parc
 Des. Date
 Des. J


 \$277,0996
 \$455078
 DBED
 \$600000
 \$52

 Doc. #
 Rec. Date
 Rec Time
 Type Desc.

 359
 05/17/1994
 11:11:00.000
 DEED
 # of Pgs. Street # 110 Street Name ALLSTON Granton/Grantee-4 EVIN LOUIS R &AL FARASUK PENELOPE A &AL TENNEY WILLIAM A &UX TEROULD SUSAN &AL

	•	₩24542≈078	
		r.	0.4
		OUITCLAIM DEED	
02155	Allston Street,	LEVIN and PENELOPE A. TARASU Medford, Middlesex County, Mas on paid, and in full considerat	sachusetts,
	DOLLARS grant to husband and wife Road, Somerville	WILLIAM A. TENNEY and SUSAN G , as tenants by the entirety, , MA	eROULD, of 33 Preston
ord		WITH QUITCH	AIM COVENANTS
MEdford, MA 359 25.88	A certain p situated in said	arcel of land with the buildin Medford, bounded and describe	ngs thereon ad as follows:
Street, 11:11:58		at the Northwesterly corner of at land now or formerly of Nye	
11ston 85/17/94	EASTERLY	on lands of said Nye and now of one Nolte, one hundred this one twelfth (134 1/12) feeta by said Allston Street about and one-half (57 1/2) feet to	rty-four and Mence running fifty-seven
NSD MSD	WESTERLY	thence seventy-six and 66/100 (76.66 bound; thence	
	NORTHERLY		
PREMISES:	WESTERLY	on a curved line by land of a and 55/100 (50.55) feet; then	
PR	WESTERLY	by land of said Nye three and feet to other land of said Ny	1 79/100 (3.79)
ŧ	NORTHERLY	on said land of Nye thirty-tw (32.32) feet to the point of	o and 32/100
1133,16 ***			
1133	Subject to rest be in force and	cictions of record as far as the effect.	te same may now
TAX:	December 13, 19	tle see deed of Miriam C. Schr 6 and recorded with said Deeds Middlesex South Registry of De	at Book
**** MASS. EXCISE TAX:	Witness our han	is and seals this day of A	pril 16, 1994.
MASS.	THUS R. HA	PENELOPE A	A tarasuk
1 0	0	. /	
	107		A CONTRACT

Then it is a matter of looking at that deed and seeing if it describes a parcel of land "with the buildings thereon." Find the reference to its prior deed by book and page, often referred to as Grantor's Title, or sometimes with the phrase "For my title, see …"



Then repeat the process with this new deed Book and Page, going back in time to a point when there was no building listed as part of the property description.

nass	landr	ecords	* Book:	Page Number:	-				
uthern Mid	dlesex Reco	rded/Registered Land	13111	143	Search	Reset	Advanced		
		Recorded Land	Book Search (Dates Available: 0	1/01/1900-Current) Book: 13	111 Page Number:	143 Document Type	s: Search All Document T	Types Town: Search Al	Towns From: 1
Select All Int	ert Selection 1	Deseloct All Print Search Res	ult View: 20/Page 50/Page 100	Page	View Det	tails <u>View I</u>	mages		
Rec. Date	Book/Page	Type Desc.	Town	Doc. #	1000				
12/15/1976	13111/143	DEED	MEDFORD	60275173	Doc. # 60275173	Rec. Date 12/15/1976	Rec Time 00.00.00.000	Type Desc. DEED	# of Pgs.
					Street #	12/13/19/10	1	DEED	ļi.
					Street #		Street Name ALLSTON ST		
					LEVIN LOUIS TARASUK PE LEVIN PENEI	NELOPE A			

Search Home Search Criteria +	Search Options • Search Helpé	kSupport + FAQ Basket						
masslandre Southern Middlesex Record			ge Number:	Search	Reset	Advanced		
	Recorded Land Book Sear	ch (Dates Available: 01/01/1900-	Current) Book: 131	1 Page Number:	143 Document Types	e Search All Document 7	ypes Town: Search All	Towns From: 1/1/19
Select All Invert Selection Desc	dect All Print Search Result View	20/Page 50/Page 100/Page		View Det	ails <u>View I</u>	nages		
Rec. Date Book/Page	Type Desc.	Town	Doc. #					
12/15/1976 13111/143	DEED	MEDFORD	60275173	Doc.# 60275173	Rec. Date 12/15/1976	Rec Time 00.00.00.000	Type Desc. DEED	# of Pgs.
				Street #	Dec://19/0	Street Name	prad	l.
				Street #		ALLSTON ST		
				Grantoe/Grantes	2			
				Grance Granes				
				SCHNEIDER 3				
				LEVIN LOUIS TARASUK PE	NELOPE A			
				LEVIN PENEL	OPE A			

	n	
	N 10.75	
I, MIRIAM	C. SCHNEIDER Meine	
of South I	Freeport in the Town of Freeport, Cumberland County, Environment, 530,000.00	
	ed, for consideration paid, and in full consideration of	
grants to L	OUTS R. LEVIN AND PENELOPE A. TARASUK, ALSO KNOWN AS PENELOPE "B' CENERGE BY the entirety, ing Street, MedGord, Middlesox County, "wind guithism commands	sett
ę		
sinclease inc		
	(Description and encumbrances, if any)	
	parcel of land with the buildings thereon situated in said bounded and described as follows:	
Beginning land now o	at the Northwesterly corner of the land herein conveyed at or formerly of Nye, thence running	
EASTERLY	on lands of said Nye and now or formerly of one Nolte, one hundred thirty-four and one tweifth (134 1/12) feet	
SOUTHERLY	to Allston Street; thence running by said Allston Street about fifty-seven and one-half	
WESTERLY	(57 1/2) feet to a bound; thence seventy-six and 66/100 (76.66) feet to a bound; thence	
and WESTERLY	on a curved line by land of said Nye fifty and 55/100	
WESTERLY	(50.55) feet; thence by land of said Nye three and 79/100 (3.79) feet to other land of said Nye; thence	
NORTHERLY	on said land of Nye thirty-two and 32/100 (32.32) feet	
	to the point of beginning.	
and Estate Deed from	Lte. see Middlessx South District Deeds, Book 5533, Page 208, of Mildred R. Meyer, Middlessx Probate Docket #479091, and Edward J. Meyer to Miriam C. Schneider dated December 15, recorded in Middlessx South District Deeds in Book 12912,	
	()	
Witness	my_hand and seal this that teenth_ day of December 19.76	
1-1-1	mirian B. dehnuder	D
1-1-1	mining & debuildes	
1-1-1	miniam B. Schulder	

	422
hereto duly authorized this twenty third day of October A.D. 19 Medford Savings Bank by Charles B. Buss, Treasurer (Corporate seal) Signed and sealed in presence of, CONDUMENTY OF MIGASQUESTRO. Mid- diesex ss. October 23, 1918. Then personally appeared the above mand Anales B. Buss, on Treasurer aforestid, and acknowledge the forego- ing Instrument to be the free act and deed of the Medford Savings Bank before me. Earl B. Kunro, Hotary Publis. My Commission expires Feb. 16, 1928.	
the Courty of Middleses and Commonweith of Massachusetts, in consider ation of one dollar and other good and valuable consideration paid by Barnd J. Mayer of said Medford.Courty aforeasid, the reseive of which is horeby animodelayed, do horeby give, great, bargain, sail, and con- yoy unto the said Mester J. Myster and his hoirs and assigns forver a certain parcel of land with the buildings thereon situated in said MEMPOND bounded and described as follows: This Pediming as the Jorch meterly corner of the land herein conveyed at land of Jye, themes run hing Smattry on lands of said Jye and one Jotts can be handred thirty- four and one twoffth (124 J/12) feet to Allaton Street: themes run hing Smattry waid Allaton Street about fifty-even and can-half [67 J/ feet to a bound; themes Emeterly ascenty-aix and sixy-six one han- dryms (136, 136, 166 to to here in those Jotts yan Testary) on a coursed line by land of Jye thry said fifty-fire one hundredge (50, 56) feet; themes Emeterly and fifty-fire one hundredge (50, 56) feet; to to the land of Jye; three and seventy-nine one han- dryms (3, 3, 7) feet to a bound; fifty to a thirty-two one hundredge (53, 3) feet to point of hering (3, 7) feet to the hard of Jye; three land bounds of Jye hirty-two and hard of Jye thirty-two and thirty-two one hundredge (53, 3) feet to point of hering the father Frankin 7, director hard mode Jordy 3.	HEYER U.S. Sterps \$6.00 D.S.R. Oct.23 + + 10
deed dated December 9, 1916 and recorded with Midleast Bouth District Decks, book 4106, page 241. This conveyance being hereby made subject to the taxes for the year 1916. TO RUZ AUD TO RUZ the granted pre- ises, with all the privilages and appurtenances thereto belonging to the said Zeward J. Mayer and his heirs and assigns to thair own use and behood forever. And we do hereby, for ourselves and our heirs, executors and administrators commant with the said grante and hai heirr and assigns that lawfully weised in fee simple of the granted	

As you go back in time with the deeds, they become a little more difficult to read. Before there were the typed structured format deeds like the ones we have just seen, there were typewritten deeds in a long, run-on narrative. Careful reading should uncover the references to the property description and to the prior deed, as shown here.

Rippo one hundred, and thinky fut to bening struct ; then terming and summing east and branded canter by dowing struct one hundred and forty fut to the place beguns at it have be it to it on a plane of lands of 6. The structures and I tell for out the bir termings to me by Brenzew and other containing sortien thereased four hundred square fut. To store and to bed the appropriate formation wit all the privileges and approximances there is beinging , little said Edward W. lovers, keins and assigns, to his and their uses through Eduard W. looms, his and assigns, to as and war uses oney former. and I the said fame it. Where for myself and my his, ese cution, and administration , do ennearly with the said Eduard W. brook his his and assigns; that I am kanfully signed in the simple of the afore granted formises : that they are for from all inc of the after granule permises : that they are for from all incombined what I have good right to dell and converg the same to the said Edward W. hower his kins and accurry forms as afpropriate; and that I will and my hiss , execution , and activities trading dual liberran ind defend the same to the said Edward W. bross his heirs and as: and approx the sound is the same causal we wave on and as injust funner against the lawful claims and demands of all presence on whence where of the said James M. Work and James wife of the said James M. Usher in taken of her alcase of a wight und till of or to both down and howelast in the granted formise. have herewrite all our bands and seals this deventuret day of have harwink at one bands and cale this deventionts day of letter in the year of Our Ford explision hundred & events our ligned, each and detined in preserve former it. Noten (each) of block Usary Middlewr so Cet 1947 Famile Neter (each). 1847. Then fur onesting opposed the adverture of James M. Noten and acknowledged the above instrument to be his for act and dust; Refere mi, Ann a. Glason Justice of the Prace. Middlewr so Och 21. 1341. Kiel and Reverbul. Allow of the State. Internet Rege Konne all Nour by-these Fromts.

When you go further back in time, the deeds were hand-written and unless you are able to read 19th century cursive, these may be difficult to decipher.

Co all pooplo to whom o tilforputforts shall toud twooting, Know ; Ri: 1 no that of Richard Russell of Oriarlos Forune in the County of Midlosop in the mattachufet; Colony in Now England Marset . for and in coufit oration of one milsuago or tomilonet whonoin & now Durie to rule granboo, Barquint and Sow by for nathan Hoado of Apswith in the Cound of Efeco in the as un anoro particularly and fully appouro by his Dood of a As also for read in confidoration of fire hundred and fifty pounds stert. so to moonoll and bruly pay by thofaid fonathan Wado tho worth whore of A to by thefo preforts asknowlody o, and thorowith to be fully Sattisfied and rontoutod, and thoro of and of ocho part & payroll thereof to fully, thearly 1st abfolutely, arguitt opowate, and Distango him the faid fondthan ilondo his houser, optoout of, and -admitirator for oper by she fo prefents, Hano granted, bargained, and Solo, alionos, onfooffod, and tonfirmod, and by britfo pout do fully_ Aloarl, & alfolussy grant, Gargaino, and Soll, alion, onfooffo and tonfine parto him the fair fonashan 10aso throoffours ? parts of air, those hand we flately purseafor of mil town Colling as

And when you go way back, to the mid 1600s as shown here, the writing gets quite tough. Beautiful, but sometimes hard to read. By the way, this was part of the transaction when Richard Russell sold most of Medford to Jonathan Wade in 1661.

Usually there is a point where a property was sold as an empty lot only, and then a few months later sold or mortgaged with a building on the lot. This gives us the time-frame when the house was built. In the late 19th century it was quite usual for houses to be built in 3 to 4 months, and even over the winter months.

If a house appears to have been put up after about 1893 or so, it is quite likely that a building permit is available for viewing at the Building Department at City Hall. Just ask to see the folder for the address you are researching.

Permit N	lo.136	Sept. 1	.7 1	18
Owner	Wilbur E. Barnard			
Builder	L.H. & F.W. Lovering			
Street	48 Vernon W. 3	Lot No.		
	Concrete block garage			
	Estimated cost \$500			
	1. 2			

The early building permits were on 3x5 index cards and listed the owner, sometimes the builder, the date, and often a construction cost estimate. Remember, however, that houses built before 1896 had different street addresses than today – all the addresses in the entire city were renumbered that year. This can lead to some confusion when researching that period.

The process I have just described is generally pretty easy. This applies to so-called Recorded Land for the vast majority of property transactions. There are also Registered Land transactions that have gone through Land Court for various reasons. These are a little harder to follow and pretty much require going to the Registry in Cambridge in person.

Some deeds also have a reference to a map or plan stored at the Registry. Some of the more recent plans are available through the Registry's web site, but older plans, say before 1928, can be found in the large Plan Books at the Registry in Cambridge. The Medford Historical Society hopes to make electronic versions of these earlier plans (going back to 1700) available to researchers at our headquarters.

Some Resources Helpful in Researching House Histories

- Medford Property Descriptions at Medford Online Assessment Database: https://gis.vgsi.com/medfordma
- **Deeds online at Middlesex South Registry of Deeds:** https://www.masslandrecords.com/middlesexsouth/
- Middlesex Grantor (seller) and Grantee (buyer) index of deeds at FamilySearch.com (Massachusetts Land Records 1620-1896)
- Medford Building Department at City Hall (building records from about 1892 to present no building records before Medford became a City in 1892)
- Plans and maps at Middlesex South Registry of Deeds (some on-line, most early plans stored at Registry of Deeds in Cambridge)
- Medford Directories at MHSM, Medford Public Library, and Ancestry.com: https://medfordhistorical.org
- Medford Town Annual Reports at MHSM and Medford Public Library: https://medfordhistorical.org
- Medford Tax Lists at MHSM and Medford Public Library: https://medfordhistorical.org
- Boston City Directories 1789-1900 at Boston Athenaeum Digital Collections: https://www.bostonathenaeum.org/digital
- U. S. Census Listings at Ancestry.com
- U. S. Newspapers at Newspapers.com (subscription)
- 19th Century U.S. Newspapers from Gale Primary Sources through Boston Public Library Online Resources
- Massachusetts Digitized Real Estate Atlases at State Library of Massachusetts: https://archives.lib.state.ma.us/handle/2452/127850
- Vital Records of Massachusetts to 1850 (births, deaths, marriages): https://ma-vitalrecords.org
- Medford Historical Register Online at Medford Public Library: https://medfordlibrary.org/resources/local-history/medford-historical-register/
- Medford Historical Maps on MHSM website: https://www.medfordhistorical.org/mapping-medford/medford-historical-maps-online/
- Medford Historical Maps at HistoricMapWorks.com
- Medford and Massachusetts Historical Maps online at the Norman B. Leventhal Map & Education Center at Boston Public Library: https://www.leventhalmap.org/
- Sanborn Insurance Maps of Medford at Library of Congress: https://www.loc.gov/collections/sanbornmaps/?fa=location:massachusetts%7Clocation:middlesex+county%7Clocation:medford

- Family Histories and Connections at FamilySearch.com
- Genealogical Research at Ancestry.com
- Charles Brooks "History of the Town of Medford, Middlesex County, Massachusetts, from its first settlement in 1630 to 1855" – Revised, Enlarged, and Brought Down to 1885 by James M. Usher:

https://archive.org/details/historyoftownofm00broo_0

This document was prepared by Will Tenney and was a handout at a lecture entitled "House Histories and Fascinating Finds" given at the Charlotte and William Bloomberg Medford Public Library on Thursday, January 12, 2023.